ISSN 2395-1621



Implementation paper on Detect Data Dissemination in Vehicular Cloud System

Priyanka S. Mane PG Student, E&TC Department Sinhgad Institute of Technology and Science, Narhe. Psmane92@gmail.com

Dr. S. N. Mali Project Guide, E&TC Department Sinhgad Institute of Technology and Science, Narhe

ABSTRACT

Directly a day's number of vehicles are extending general coming to fruition, subsequently movement issues and tainting. Among both the halting is the noteworthy concern. Splendid Parking System (SPS) typically can be to a great degree helpful to check the unfilled halting specifically geographic locale or a particular stopping zone low cost sensor, ceaseless data and modified prepayment will provoke spare halting spot or availability of free ceasing place likely be open. Considering this enormous issue, a lot of makers contributed a ton in checking SPS and organization of SPS with the help of various headways including remote sensor orchestrate, Bluetooth, ZigBee, RFID, GSM, Cameras, joined by different programming plans in perspective of compact application. Considering the issues of ceasing system we will complete the bona fide plan of halting structure by using ARDUINO (AT mega 2560) which is related with the Ethernet shield. IR sensor sense the ceasing spaces which is void or not and that will be appeared on site page.

Keywords: RFID,GSM,IOT

I. INTRODUCTION

In the advancement of traffic administration frameworks, a savvy stopping framework was made to diminish the cost of procuring individuals and for ideal utilization of assets for auto stop proprietors. Presently, the basic strategy for finding a parking spot is manual where the driver for the most part finds a space in the road through fortunes and experience. This procedure requires significant investment and exertion and may prompt the most pessimistic scenario of neglecting to find any parking spot if the driver is driving in a city with high vehicle thickness. The option is to find a pre defined auto stop with high limit. Be that as it may, this is not an ideal arrangement on the grounds that the auto stop could more often than not be far from the client goal. Stopping issue turns out to be increasingly all inclusive among most urban communities in our nation, this not just irritated most drivers and the wide masses of people on foot, in the meantime additionally brought on extraordinary effect on open transport and urban request. In any case, drivers still can't accomplish stopping data in time on account of there have enough parking spot, prompt the stopping "huge

ARTICLE INFO

Article History Received: 31th May 2017 Received in revised form : 1th June 2017 Accepted: 3th June 2017 Published online : 3th June 2017

however pointless". Trouble in getting parking spot has brought about broad worry of the general public from all kinds of different backgrounds, investigates on the best way to take care of the stopping issues have incredible relationship to the general population's personal satisfaction and the foundation of a congruous society, so acquiring stopping data convenient and distributing the unfilled parking spot data is of awesome social criticalness. Finding an empty parking spot amid the surge hours is a typical issue in the greater part of the urban areas. It is evaluated that 30% of the day by day movement blockage in a urban downtown region is created by vehicles cruising for parking spot, and that a driver spends by and large 7.8 min to discover a parking space. This not just aims exercise in futility and fuel for drivers searching for stopping additionally builds air contamination and drivers' dissatisfaction. The current accomplishments in the Internet of Things (IoT) empowering advances open up chances to create inventive keen stopping frameworks, ready to essentially diminish the activity blockage and enhance the residents' personal satisfaction. Among the rising remote advances, the Radio Frequency Identification (RFID) and

www.ierjournal.org

Wireless Sensor Networks (WSNs) speak to two of the most encouraging possibility to execute a total shrewd condition. Specifically, RFID is an ease and low-control innovation comprising of latent gadgets, called labels, which can transmit the put away information when fueled by the electromagnetic field produced by an investigative specialist, called peruser. Since detached RFID labels needn't bother with a wellspring of vitality to work, their lifetime can be measured in decades, along these lines making the RFID innovation appropriate for some application situations. Nonetheless, the fundamental downside of RFID innovation comes from the way that labels can work exclusively under the peruser scope district, hence making the utilization of this arrangement constrained to question ID in little regions.

II. LITERATURE SURVEY

An expansive segment of the researchers in their diverse works cleared up basically the issue of applying tried and true halting heading and information systems (PGIS), by finding the vacant space in ceasing openings and doling out such information to the auto proprietors. The dominating works can be extensively considered in two zones, for instance, Wireless sensor compose based structures and Camera-based systems.

[1]Y. Geng and C. G. Cassandras, "A new 'smart parking' system based on Optimal resource allocation and reservations," in Proc. 14 th Int. IEEE Conf.

Intell.Transp.Syst. (ITSC), Oct. 2011, pp. 979-984.We propose a novel "smart parking" framework for a urban situation. The framework allots and holds an ideal parking spot in view of the driver's cost work that joins vicinity to goal and stopping cost. Our approach fathoms a blended whole number straight programming (MILP) issue at every choice point defined in a period driven grouping. The arrangement of each MILP is an ideal designation in view of ebb and flow state data and is refreshed at the following choice point with a certification that there is no asset reservation conflict and that no driver is ever alloted an asset with a cost work higher than this present driver's ebb and flow cost work esteem. In light of recreation results, contrasted and uncontrolled stopping procedures or cutting edge direction based frameworks, our framework decreases the normal time to find a parking spot and the stopping cost, though the general stopping limit is all the more efficiently used. We additionally depict full usage in a carport to test this framework, where another light framework plan is proposed to ensure client reservations.

[3] Y. Geng and C. G. Cassandras, "New 'smart parking' system based on resource allocation and reservations," IEEE Trans. Intell. Transp. Syst., vol. 14, no. 3, pp. 1129– 1139, Sep. 2013.We propose a novel "smart parking" system for an urban environment. The system assigns and reserves an optimal parking space based on the driver's cost function that combines proximity to destination and parking cost. Our approach solves a mixed-integer linear programming (MILP) problem at each decision point defined in a time-driven sequence. The solution of each MILP is an optimal allocation based on current state information and is updated at the next decision point with a guarantee that there is no resource reservation conflict and that no driver is ever assigned a resource with a cost function higher than this driver's current cost function value. Based on simulation results, compared with uncontrolled parking processes or state-of-the-art guidancebased systems, our system reduces the average time to find a parking space and the parking cost, whereas the overall parking capacity is more efficiently utilized. We also describe full implementation in a garage to test this system, where a new light system scheme is proposed to guarantee user reservations.

[4]X. Zhao, K. Zhao, and F. Hai, "An algorithm of parking planning for smart parking system," in Proc. 11th World Congr. Intell. Control Autom. (WCICA),

2014, pp. 4965-4969. There are such a variety of vehicles on the planet and the quantity of vehicles is expanding quickly. To reduce the stopping issues brought on by that, the brilliant stopping framework has been produced. The stopping arranging is a standout amongst the most critical parts of it. A compelling stopping arranging technique improves the utilization of stopping assets conceivable. In this paper, we display a practical technique to do stopping arranging. We change the stopping arranging issue into a sort of direct task issue. We take vehicles as occupations and parking spots as operators. We take separates amongst vehicles and parking spots as expenses for operators doing tasks. At that point we outline a calculation for this specific task issue and take care of the stopping arranging issue. The technique proposed can give convenient and efficient control data to vehicles for a continuous brilliant stopping framework. At long last, we demonstrate the viability of the technique with investigations over some data, which can mimic the circumstance of doing stopping arranging in this present reality.

[5] L. Mainetti, L. Palano, L. Patrono, M. L. Stefanizzi, and R. Vergallo, "Integration of RFID and WSN technologies in a smart parking system," in Proc. 22nd Int. Conf. Softw., Telecommun. Comput. Netw. (SoftCOM), 2014, pp.z 104-110. pp.z 104-110. Brilliant Parking System (SPS) in light of the incorporation of Ultra-High Frequency (UHF) Radio Frequency Identification (RFID) and IEEE 802.15.4 Wireless Sensor Network (WSN) advancements is introduced. The framework can gather data about the inhabitance condition of parking spots, and to direct drivers to the closest empty parking space by utilizing a tweaked programming application. Such application likewise influences a NFC-based e-wallet framework to enable clients to pay for the stopping charge. Moreover, a product application in view of RESTful Java and Google Cloud Messaging (GCM) innovations has been introduced on a Central Server with a specific end goal to oversee ready occasions (e.g. inappropriate utilization of a saved space or termination of the obtained time). In such a case, it quickly illuminates the activity cops through an Android portable application, which has been outlined specially appointed for the considered situation. A proof-of-idea has exhibited that the proposed arrangement can meet the genuine necessities of a SPS.C. Shiyao, W. Ming, L. Chen, and R. Na, "The exploration and actualize of the wise stopping reservation administration framework in view of ZigBee innovation,"

www.ierjournal.org

With the fast advancement of economy and the change of city modernization level, movement blockage and stopping have turned out to be not kidding social issues because of the unstable development of the per capita measure of vehicle. So this paper advanced the outline and execution of brilliant stopping framework attempting to take care of the stopping issue. The base some portion of this framework is made out of ZigBee system which sent weight data to PC through an organizer and after that refresh database. The application layer can rapidly get the stopping data through the Internet, and utilize focal points of Webservice to accumulate all the scattered stopping data tobring accommodation to the general population who need to get a stopping position.

III. METHODOLOGY

The methodology shows that actual block diagram of proposed system.

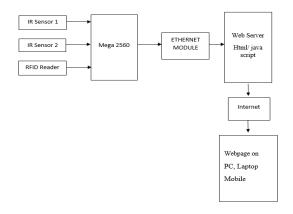


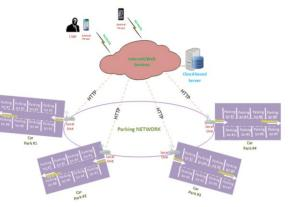
Figure 1: Block diagram of Car Parking System

The above chart demonstrates the real auto paring framework. Here the IR sensors are associated at information side. Radio recurrence ID (RFID) is likewise utilized at info side which is associated with the Arduino board. The Ethernet module which is associated with web server which demonstrates the stopping area at the yield side

IV. PROPOSED ARCHITECTURE

A.SYSTEM OVERVIEW

The framework utilizes the WSN comprising of RFID innovation to screen auto parks. A RFID peruser tallies the rate of free parking spots in every auto stop. The utilization of RFID encourages execution of an expansive scale framework with ease. The framework gives a system to anticipate question in the auto stop and limits sat around idly in searching for a parking spot. In the wake of signing into the framework, the client can pick a reasonable parking spot. Data on the chose stopping area will be affirmed to the client by means of notice. At that point, the framework refreshes the status of the parking spot to ``pending" amid which time the framework won't enable different clients to save it. In the event that after a specific time of pending time the framework confirms that no auto is stopped in that space, then it changes the status to ``available." The framework will refresh the status from the WSN hub (the status of auto stop spaces) when another auto participates in the framework. In this way, the status of the general stopping framework is constantly refreshed continuously. The framework will help plot the stopping time for each parking spot continuously and can bolster the business with hourly stopping charges.



Fi

gure 2: Archietecture of car parking system in vehicular cloud system

B. SYSTEM ARCHITECTURE

Fig.2 shows our smart IoT parking system. Elements in the system:

Cloud-Based Server: This is a Web entity that storesthe resource information provided by local units locatedat each car park. The system allows a driver to search and information on parking spaces from each car park without the need to directly access the local server node by directly accessing the cloud-based server.

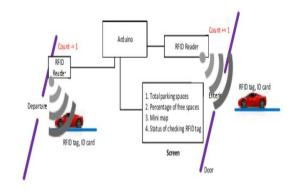


Figure 3 : Local unit

Local Unit: This unit is located in each car park and stores the information of each parking space, as shown in Fig.3. The local unit includes the following:

Control Unit: This is an Arduino module, which is connected using an RFID reader. The card reader authenticates the user information and then displays this

www.ierjournal.org

information on the screen. If the information of the RFID tag or card is correct, the Arduino module will control the opening of the door for thevehicle to enter. The Arduino module connects with the cloud server through an Internet connection to transfer data from the local car park to the cloud server database.Screen: This displays information on the capacity

of the local car park, the total current percentage of free spaces, the status of the RFID tag check, the user card when entering, and a mini map of the local car park.

RFID Tag or ID card: This is used to checkand authenticate user information and calculate thepercentage of total free spaces in each car park.


Software Client: This is an application software system.Running on Android operating system, the users willinstall it on their smartphones and use it to reserve parking spaces.The users access the system via 3G/4G mobile connections.

Screen: This displays information on the capacity of the local car park, the total current percentage of free spaces, the status of the RFID tag check, the user card when entering, and a mini map of the local car park.

V. RESULT



Figure 4: Parking slot is empty.



Figu

re 5: Parking slot is acquired.


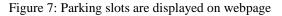


Figure 6: Four Parking slot are acquired.

	Check Status	
Parking Slot 1	Not Requested	
Parking Slot 2	Not Requested	
Parking Slot 3	Not Requested	
Parking Slot 4	Not Requested	
Parking Slot 5	Not Requested	
Parking Slot 6	Not Requested	
Parking Slot 7	Not Requested	
Parking Slot 8	Not Requested	



VI. CONCLUSION

This paper has proposed a stopping framework that enhances execution by diminishing the quantity of clients that neglect to discover a parking spot and limits the expenses of moving to the parking spot. Our proposed design and framework has been effectively reproduced and executed in a genuine circumstance. The outcomes demonstrate that our calculation essentially diminishes the normal sitting tight time of clients for stopping. Our outcomes nearly concur with those of our proposed numerical models. The reenactment of our framework accomplished the ideal arrangement when the vast majority of the vehicles effectively found a free parking spot. The normal holding up time of every auto stop for administration ends up noticeably negligible, and the aggregate time of every vehicle in every auto stop is diminished. In our future review, we will consider the security parts of our framework and additionally execute our proposed framework in expansive scales in this present reality.

REFERANCES

- [1] Y. Geng and C. G. Cassandras, "A new 'smart parking' system based on optimal resource allocationandreservations,"inProc.14thInt.IEEEConf. Intell. Transp. Syst. (ITSC), Oct. 2011, pp. 979–984.
- [2] Y. Geng and C. G. Cassandras, "New 'smart parking' system based on resource allocation and reservations," IEEE Trans. Intell. Transp. Syst., vol. 14, no. 3, pp. 1129–1139, Sep. 2013.

- [3] X. Zhao, K. Zhao, and F. Hai, "An algorithm of parking planning for smart parking system," in Proc. 11th World Congr. Intell. Control Autom. (WCICA), 2014, pp.4965–4969.
- [4] L. Mainetti, L. Palano, L. Patrono, M. L. Stefanizzi, and R. Vergallo, "Integration of RFID and WSN technologies in a smart parking system," in Proc. 22nd Int. Conf. Softw., Telecommun. Comput. Netw. (SoftCOM), 2014, pp. 104–110.
- [5] C. W. Hsu, M. H. Shih, H. Y. Huang, Y. C. Shiue, and S. C. Huang, "Verification of smart guiding system to search for parking space via DSRC communication," in Proc.2th Int Conf. ITS Telecommun. (ITST), 2012, pp. 77–81.
- [6] Ryangsoo Kim,Hyuk Lim,and Bhaskar Krishnamachari "Prefetching-Based Data Dissemination in vehicular cloud system".IEEE Transactions On Vehicular Technology, Vol. 63, No. 6, July 2014.

[7] Surbhi Maggo, 2Reema Aswani" AUTOPARK: A SensorBased,ofscienceandtechnology(KIST),Rwandain2012 andAutomatd, Secure and Efficient Parking Guidance System"Jaypee Institute of Information Technology, IndiaIOSR Journal of Computer Engineering (IOSRJCE)ISSN: 2278-0661, ISBN: 2278-8727Volume 8 issue 3(Jan-Feb 2013, PP-47-56)